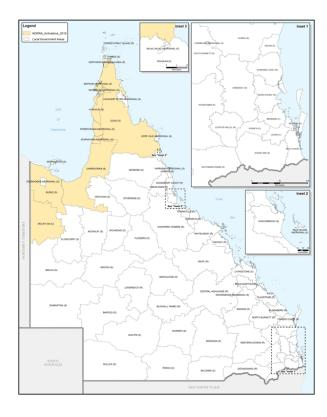
Disaster Event – Far North and North West Queensland Tropical Low, 14 – 18 March 2016



Event and Timing –

A slow moving tropical low impacted Far North and North West Queensland communities between 14 and 18 March 2016.

Assistance Activated -

The Minister for Police, Fire and Emergency Services, activated the Commonwealth/State Natural Disaster Relief and Recovery Arrangements (NDRRA).

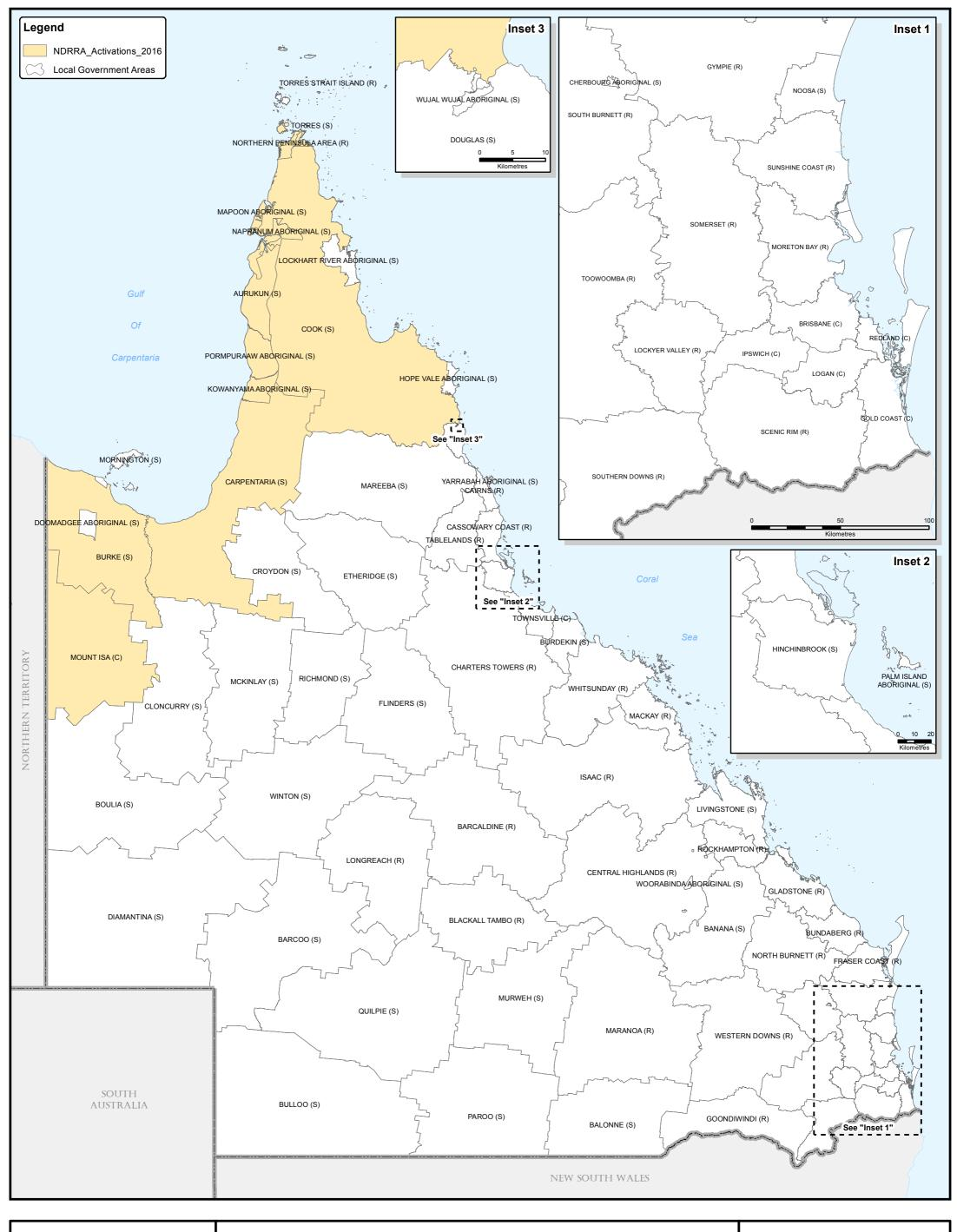
NDRRA Relief Measures Activated -

- Counter Disaster Operations
- Restoration of Essential Public Assets

Area formally defined (by the Minister for Police, Fire and Emergency Services) for receipt of NDRRA Relief measures –

"Communities within far north and north west Queensland affected by the tropical low and associated heavy rainfall and flooding, 14 – 18 March 2016"

LGA	Counter Disaster Operations	Restoration of Essential Public Assets
Aurukun Shire Council	✓	✓
	activated 31/03/16	activated 31/03/16
Burke Shire Council	✓	✓
	activated 31/03/16	activated 31/03/16
Carpentaria Shire Council		√
		activated 18/04/16
Cook Shire Council		√
		activated 18/04/16
Kowanyama Aboriginal Shire	✓	√
Council	activated 31/03/16	activated 31/03/16
Mapoon Aboriginal Shire Council		√
		activated 13/04/16
Mt Isa City Council		, , , , , , , , , , , , , , , , , , ,
		activated 18/04/16
Napranum Aboriginal Shire Council		V
·		activated 13/04/16
Northern Peninsula Area Regional		V
Council		activated 13/04/16
Pormpuraaw Aboriginal Shire	√ +:	titttttt
Council	activated 31/03/16	activated 31/03/16
Torres Shire Council		tir t 1 40/04/40
		activated 18/04/16




Queensland Reconstruction Authority
1800 110 841
www.qldreconstruction.org.au

Queensland Reconstruction Authority

NDRRA Activation as at 19/04/2016

Far North and North West Queensland Tropical Low 14 - 18 March 2016



This map has been prepared for QFES. Other users must satisfy themselves that it is accurate and suitable for their purposes. The Queensland Reconstruction Authority does not accept responsibilit for any loss or damage that may arise from the use of or reliance on this map.